

# Idaho 2024 Landowner Appreciation Program

Deer, Elk, Pronghorn and Bear

The Future of Idaho's Wildlife and Hunting Heritage is Dependent upon its Landowners





### Access Yes! — A Landowner/Sportsman Program

The Idaho Department of Fish and Game administers a private lands access program called *Access Yes!*. The program compensates willing landowners for providing fishing and hunting access for sportsmen. Contact your nearest Fish and Game office for more information.



# 2024 — LAP Rules and Application

Controlled Hunt Application on Page 35, Application Period is May 15 - June 15



# THE HABITAT IMPROVEMENT PROGRAM

Private lands habitat is a key to many wildlife populations in Idaho. The Habitat Improvement Program, HIP for short, is a technical assistance and cost-share program designed to help landowners create or improve habitat for waterfowl, upland game birds, and many other species.

### What Does HIP Do?

HIP assists private landowners by:

- Providing project planning
- Providing special equipment
- Helping with project cost

For more information, contact your local regional Idaho Fish and Game office (listed on the back of this brochure).

# **Land and Applicant Registration**

Landowners must register their land before they apply for Landowner Appreciation Program (LAP) tags. They only have to register their land once, but if their land eligibility changes in future years, they must update their registration.

Land registration must be submitted on a form provided by Idaho Fish and Game. Along with it, the landowner must provide Fish and Game a copy of the deed(s) bearing the name(s) of the owner(s), the most recent tax assessment(s), and a map of the eligible property. Fish and Game will certify the registration and land description and return a copy to the landowner. The LAP registration process is open year around, however Landowners are encouraged to submit their registration packet prior to May 1 of the current year to ensure timely review and approval prior to the controlled hunt application period.

# **Eligibility Rules**

**Property:** To be eligible for the first drawing property must be at least 640 acres of land in one controlled hunt area whether owned by one or more persons, a partnership, or corporation. It shall not include any government lands. Landowners with between 320 and 639 acres of land in one controlled hunt area are eligible to fill out an application and purchase leftover LAP tags available beginning July 15 (or next business day) at 10:00 am MTN. Leftover tags will be sold on a first-come, first-served basis.

Only property that is used by, and provides significant habitat values for deer, elk, pronghorn or black bear qualifies for the Landowner Appreciation Program. Landowners may only apply for species that use the property.

Landowners will only be eligible to apply for LAP controlled hunts occurring where their registered property is located (see controlled hunt area descriptions for each species).

**Applicants:** Only one LAP tag per species may be issued for eligible property consisting of between 320 and 4,999 acres. One additional tag may be issued to a landowner or designated agent for eligible property of 5,000 acres or more.

All registered landowners with 640 or more acres of significant deer, elk, pronghorn or black bear habitat will receive a chance at drawing one LAP tag (per eligible species) before any landowner with 5,000 or more acres receives a chance at drawing a second LAP tag (per eligible species). This rule helps to distribute available LAP tags to more registered landowners.

If more than one application is received for eligible property consisting of 320 to 4,999 acres, all applications will be disqualified. If more than two applications are received for

eligible property consisting of 5,000 acres or more, all applications will be disqualified.

A successful landowner, corporate or partnership representative drawing a LAP tag may, without cost, designate to whom the tag will be issued. If the designee already has a general season tag for the species drawn, they will need to exchange the tag for the designated LAP tag at a regional office. This exchange **must** take place prior to the opening season dates for which the general season tag is valid. Exchanges requested after the opening of a general season for which the general tag is valid will not be allowed.

Eligible applicants are limited to landowners listed on the Landowner Appreciation Program Registration form.

"Landowner" is defined as any person or corporation whose name appears on a deed as the owner of eligible property or whose name appears on a contract for sale of eligible property as the purchaser; and any affiliates, management companies, associated entities, wholly-owned subsidiaries, corporations, or limited liability corporations wherein fifty percent (50%) or more of the ownership or controlling interest is maintained by a single individual, partnership or corporation.

"Authorized Corporate Representative" is defined as any shareholder in a corporation, designated in writing by the corporation as the eligible applicant, who is in actual physical control of the eligible property.

# Requirement of Non-Landowner Applicants

Corporate / Partnership Representatives: If the person registering is an authorized corporate or partnership representative, he or she must submit with their registration written verification from the board of directors, partnership, or an officer of the corporation, other than them self, verifying that he or she is authorized to register the property and eligible applicants.

# **Hunt Areas and Tags**

LAP tags are made available for controlled hunt areas designated by Idaho Fish and Game.

# Hunt areas may differ by species (e.g., deer, elk, pronghorn, black bear).

Applications which are not drawn for the first choice hunt will automatically be entered into a second choice drawing provided the second choice hunt applied for has not been filled

All big game rules apply to persons applying for, or hunting with, LAP tags, **except**:

 You are eligible to apply for an LAP tag even if you have applied for a moose, bighorn sheep, or mountain goat hunt.  Successful LAP tag applicants for antlered deer, antlered elk and pronghorn hunts are exempt from the one-year waiting period after being drawn.

### **Motorized Hunting Restriction**

Use of motorized vehicles by hunters as an aid to hunting big game is restricted in certain areas. A full description of the rule can be found in IDAPA 13.01.08.411, 13.01.08.412, or the 2024 Big Game Seasons and Rules brochure. In summary, the rule states motor vehicle use as an aid to hunting for wildlife is restricted to established roadways open to motorized traffic capable of travel by full-sized automobiles. A full-size automobile is any motorized vehicle with a gross weight in excess of 1500 pounds. Established roadways will be considered any roadway-dirt or better-showing signs of repeated use by full-sized vehicles and typically have depressed wheel tracks and minimal to no vegetation in the wheel tracks. Vehicle users can retrieve game, pack camps or ride for pleasure as long as they are in compliance with land manager or private landowner restrictions. The rule does not apply to private lands with permission from the landowner.

See the 2024 Big Game Seasons and Rules brochure, Pages 104-106, for complete rules on Motorized Hunting Restrictions.

# Chronic Wasting Disease (CWD) Testing Required for Mule Deer and White-tailed Deer

The Idaho Fish and Game Commission designated mandatory CWD testing on all mule deer and white-tailed deer in Units 14, 18, 23, 24 and 32A within 10 days of harvest. See **idfg.idaho.gov/cwd** for more information on testing and testing locations.

**CWD Designated Management Zone:** In March 2024 the Idaho Fish and Game Commission updated the CWD Management Zone to Units 14 and 18. It is unlawful to transport the carcass or any part of deer, elk, or moose out of any CWD Management Zone, see the following for more information.

# CWD Rules for Big Game Transportation and Possession in Idaho. It is Unlawful To:

- Transport the carcass or any part of deer, elk, or moose out of any CWD Management Zone to any portion of the state that is not a designated CWD Management Zone; or
- Import into Idaho the carcass or any part of deer, elk, or moose from another state, Canadian province, or country (other than Canada) with any documented CWD;
- Possess the carcass or any part of deer, elk, or moose imported from another state, Canadian province, or country with a documented case of CWD; or

transported out of any CWD Management Zone to or across any part of the state that is not a designated CWD Management Zone.

See the 2024 Big Game Seasons and Rules brochure, Page 96, for CWD exceptions.

### **Special Restrictions**

Landowner Appreciation Program (LAP) participants may hunt only within the boundaries described in the hunt area designated by Fish and Game.

No person shall kill more than one deer, elk or pronghorn in a calendar year **except**:

- An additional deer, elk or pronghorn may be taken by persons holding tags for special depredation hunts.
- When an additional deer or elk is taken in an "extra" deer or elk hunt when the taker has a tag for that hunt. A person is allowed only one (1) extra tag per species in a calendar year.
- An additional deer or elk may be taken by persons who have purchased leftover nonresident deer or elk tags.
- An additional deer, elk, or pronghorn may be taken by persons holding a Super Hunt or Super Hunt Combo tag(s) for the given species.

In no event shall any person take more deer, elk, pronghorn or black bear during a calendar year than the number of tags they legally possess for each species.

# Sale of Tags Prohibited

Idaho State Law prohibits the selling or marketing of LAP tags.

# **Application Fees**

Personal checks or money orders are accepted.

The resident application fee is \$6.25 for each application for each species. The nonresident application fee is \$18.00 for each application for each species. Successful applicants can purchase tags at any Regional office, hunting license vendor or by phone. Tag fees will not be accepted with applications.

Application fees are based on residency status of the registered landowners. If the landowner is a resident, they will need to submit \$6.25 for each application for each species. If the landowner is a nonresident, they will need to submit the nonresident application fee of \$18.00 for each application for each species. Individuals designated LAP tags must pay the appropriate tag fees based upon their own residency status.

**Application Deadline:** The application period is May 15 - June 15 for deer, elk, pronghorn and fall black bear controlled hunts. Applications will be entered in the random drawing for tags, which will be weighted to allow one chance for each 640 acres of eligible property to each applicant. *Applications must be postmarked by* 

*June 15 to be accepted.* See page 35 for controlled hunt application.

Successful applicants will be notified no later than July 15.

Applications for leftover tags will be available beginning July 15 (or next business day) at 10 am MTN, of each year on a first-come, first-served basis. For a list of leftover tags contact your local Regional office after July 1. Landowners will only be eligible to apply for leftover tags where their registered property is located (see controlled hunt area descriptions for each species following controlled hunts). Only signed controlled hunt applications from registered landowners will be accepted and must be accompanied by the appropriate application fees.

The application period for spring black bear controlled hunts is January 15 - February 15.

# **Mandatory Report Requirements**

All deer, elk and pronghorn hunters are required to complete a Mandatory Hunter Report for each tag they purchase. Hunters are required to submit a report by phone or internet for each tag within 10 days after harvest. Hunters who do not harvest are required to report within 10 days after the close of the hunting season for which their tag was valid.

Report your hunt online by signing into your Idaho Fish and Game account at **GoOutdoorsIdaho.com** or **idfg.idaho.gov/hunt/report**.

To submit your hunter report by phone to a live operator, 7 days a week, between 7:00 a.m. and 10:30 p.m. call toll free 1-877-268-9365 (excluding major holidays).

Any hunter killing a black bear must, within 10 days of kill:

- Present the skull and portion of the hide to an Idaho Fish and Game regional office, official check point, or a Fish and Game conservation officer for removal and retention of a premolar tooth and to have the hide tagged with an official state export tag. No person, who does not possess a fur buyer or taxidermist license with appropriate import documentation, shall have, except during the open season and for 10 days after the close of the season, any raw black bear pelt that does not have an official state export tag attached (either Idaho's or another state's official export documentation).
- A hunter may authorize another person to comply with the above requirements if that person possesses enough information to accurately complete the necessary form. Proxy statement required.
- Please thaw your black bear hide and skull before bringing it in for tagging or staff members may not be able to complete check-in.



If you have information about a wildlife violation.

Make The Call: 1-800-632-5999

- The Citizen's Against Poaching (CAP) Hotline is open 24/7/365.
- Callers can remain anonymous, and may be eligible for a cash reward.
- The more details a caller can provide, the better! Examples: License plates, suspect descriptions, dates/times, locations, and wildlife involved.

# Know Idaho's Trespass Law

All persons must have written permission, or other lawful form of permission, to enter or remain on private land to shoot any weapon or hunt, fish, trap or retrieve game.

A person should know land is private and they are not allowed without permission if:

- The property is associated with a residence, business
- Or, it is cultivated
- Or, it is fenced or enclosed in a way that delineates the private property
- Or, it is unfenced and uncultivated, but is posted with conspicuous "no
  trespassing" signs or bright orange/fluorescent paint at all property corners
  and boundaries where the property intersects navigable streams, roads,
  gates and rights-of-way entering the land and posted in a way that people
  can see the postings.
- Any person must leave private property when asked to do so by the owner or agent.

**Note**— It is illegal for anyone to post public land that is not held under an exclusive control lease. Private posting at navigable streams shall not prohibit access to navigable streams below the high-water mark as allowed by Idaho law. **For more details visit: Idfg.Idaho.gov/2018-trespass-law** 

#### **PERMISSION FORM**

Permission given to (print):

Dates permission is valid:
from:
to:
General Description of
Property:

Landowner Name (print):

Owner or Agent Signature:

A property owner may revoke permission at any time.





5

# CHRONIC WASTING DISEASE

Updated March 2024 –
See page 96 of the 2024 Big Game Seasons and Rules

# **Hunting in a Chronic Wasting Disease Management Zone**

In March 2024 the Idaho Fish & Game Commission updated the Chronic Wasting Disease (CWD) Management Zone to Units 14 and 18. Unit 15 is no longer part of the CWD Management Zone.

# Transport Rules Apply to Deer, Elk, and Moose From a CWD Management Zone

It is unlawful to transport deer, elk, or moose out of a designated CWD Management Zone - currently Units 14 and 18. However, there are exceptions for meat and some other animal parts, see page 96 of the 2024 Big Game Seasons and Rules.

# CWD Testing Required for Mule Deer and White-tailed Deer Within 10 Days of Harvest in Units 14, 18, 23, 24 and 32A

The Commission established mandatory CWD testing for all mule deer and white-tailed deer in **Units 14, 18, 23, 24 and 32A,** see page 3.

# Should I get my deer, elk or moose tested for CWD if I harvest outside of the Required Test Units?

- Yes, testing is recommended for
  - Elk and moose harvested in Units 14, 18, 23, 24, or 32A.
  - Deer, elk and moose harvested in any unit adjacent to Units 14, 18, 23, 24, or 32A.
  - Deer, elk, and moose harvested in any unit that borders Montana, Wyoming, or Utah.
- **Hunters who harvest in any other units** and are concerned if their deer, elk, or moose may be infected with CWD.



For up-to-date CWD information and sampling instructions go to idfg.idaho.gov/cwd



# Landowner Appreciation Program (LAP) Deer Controlled Hunts (1,194 Deer Tags)

Hunters: Please check Deer Controlled Hunt Area descriptions on pages 13 - 14.
Hunt Areas may change annually.

#### 2024 LAP Controlled Deer Hunts Antlered Deer Controlled Hunt No. Tags **Season Dates** Notes **Hunt Areas** 1301 1-1<sup>a</sup> (see pg 13) 6 Aug 30 - Dec 1 1302 5 Oct 10 - Nov 3 11 Mule deer only 1303 11 Nov 10 - Nov 24 Mule deer only 3 Mule deer only, 1304 5 Oct 10 - Nov 3 11A Very limited access because of private property Mule deer only, 11A 3 Nov 10 - Nov 30 1305 Very limited access because of private property Mule deer only, Oct 10 - Nov 3 1306 13 13 Very limited access because of few roads and private property Mule deer only, Chronic Wasting Disease Transport Rules Apply 1307 14 19 Oct 10 - Oct 31 and Testing Required, See Page 3 Mule deer only, Nov 1 - Nov 20 Chronic Wasting Disease Transport Rules Apply 1308 14 19 and Testing Required, See Page 3 Mule deer only, Chronic Wasting Disease Transport Rules Apply 18 6 Oct 17 - Nov 9 1309 and Testing Required, See Page 3 Mule deer only, 18 Nov 10 - Nov 30 Chronic Wasting Disease Transport Rules Apply 1310 2 and Testing Required, See Page 3 Oct 10 - Nov 24 1311 19A 1 6 Nov 1 - Nov 24 1312 22 23 Oct 10 - Nov 24 1313 3 Chronic Wasting Disease Testing Required, See Page 3 1314 25 1 Oct 10 - Nov 24 1315 30A 3 Oct 10 - Oct 31 Motorized Hunting Rule Applies, See Page 3 1316 31 3 Oct 10 - Nov 24 See note 1, Page 12, 32 4 Oct 10 - Nov 24 1317 Motorized Hunting Rule Applies, See Page 3 Chronic Wasting Disease Testing Required, See Page 3, 32A Oct 10 - Nov 24 3 1318 Motorized Hunting Rule Applies, See Page 3

2

20

38-2<sup>b</sup> (see pg 14)

39

1319

1320

Short range weapons only, Very limited access

Oct 10 - Nov 24

Aug 15 - Sep 30

<sup>&</sup>lt;sup>a</sup> This hunt includes other units or parts of other units.

<sup>&</sup>lt;sup>b</sup> This hunt includes only a portion of this unit.

#### 2024 LAP Controlled Deer Hunts **Antlered Deer** Controlled Hunt No. **Season Dates** Notes Tags **Hunt Areas** 1321 40 Nov 1 - Nov 24 20 1322 41 10 Nov 1 - Nov 24 See note 1, Page 12 1323 42 8 Nov 1 - Nov 24 1324 44 23 Sep 15 - Oct 31 See note 1, Page 12, 1325 45 19 Oct 15 - Oct 31 Motorized Hunting Rule Applies, See Page 3 Oct 5 - Oct 31 Motorized Hunting Rule Applies, See Page 3 1326 47 5 See notes 1 and 2, Page 12, 47-1<sup>a</sup> (see pg 14) Nov 15 - Nov 30 1327 1 Motorized Hunting Rule Applies in Unit 47, See Page 3 Nov 10 - Nov 24 1328 48 1 1329 49 1 Nov 10 - Nov 24 Motorized Hunting Rule Applies, See Page 3 Portion of Unit only, 50-1<sup>b</sup> (see pg 14) Oct 10 - Nov 30 1330 1 Motorized Hunting Rule Applies, See Page 3 8 Motorized Hunting Rule Applies, See Page 3 1331 52 Oct 5 - Oct 31 1332 54 Oct 5 - Oct 31 30 54 Nov 15 - Nov 30 1333 2 1334 55 (see pg 14) 3 Aug 15 - Sep 24 1335 55 (see pg 14) 32 Oct 5 - Oct 31 5 1336 57 Oct 5 - Oct 31 1337 57 Nov 15 - Nov 30 1 Motorized Hunting Rule Applies, See Page 3 1338 58-1<sup>a</sup> (see pg 14) Oct 10 - Nov 30 1 1339 60-1<sup>a</sup> (see pg 14) 4 Oct 10 - Nov 30 See note 1, Page 12 1340 62 2 Oct 10 - Nov 30 66 Motorized Hunting Rule Applies, See Page 3 1341 1 Oct 10 - Nov 30 See note 3, Page 12 1342 67 4 Oct 10 - Nov 30 1343 69 Oct 10 - Nov 30 Motorized Hunting Rule Applies, See Page 3 1 Archery only, Aug 30 - Sep 30 Motorized Hunting Rule Applies, See Page 3 1344 70 17 Oct 10 - Oct 31 Motorized Hunting Rule Applies, See Page 3 73 Oct 10 - Oct 24 Motorized Hunting Rule Applies, See Page 3 1345 24 4 Motorized Hunting Rule Applies, See Page 3 1346 73 Oct 10 - Oct 31 Archery only, Aug 30 - Sep 30 Motorized Hunting Rule Applies, See Page 3 78 20 1347 Motorized Hunting Rule Applies, See Page 3 Oct 10 - Oct 31

<sup>&</sup>lt;sup>a</sup> This hunt includes other units or parts of other units.

<sup>&</sup>lt;sup>b</sup> This hunt includes only a portion of this unit.

2024 LAP Controlled Hunts Antlerless Deer							
Hunt No.	Controlled Hunt Areas	Tags	Season Dates	Notes			
1348	44	25	Oct 10 - Nov 10				
1349	45	63	Nov 1 - Nov 10	See note 1, Page 12, Motorized Hunting Rule Applies, See Page 3			
1350	52	10	Oct 10 - Oct 31	Motorized Hunting Rule Applies, See Page 3			
1351	55 (see pg 14)	10	Nov 1 - Nov 14				

2024 LAP Controlled Hunts Either Sex Deer							
Hunt No.	Controlled Hunt Areas	Tags	Season Dates	Notes			
1352	8A	5	Dec 2 - Dec 20	Archery or Muzzleloader <b>only</b> , White-tailed deer <b>only</b>			
1353	10A	5	Nov 21 - Dec 20	Archery or Muzzleloader <b>only</b> , White-tailed deer <b>only</b>			
1354	39-1 <sup>a</sup> (see pg 14)	200	Oct 10 - Oct 31				
1355	60-2 <sup>a</sup> (see pg 14)	13	Oct 5 - Nov 8	See note 1, Page 12			
1356	63A	5	Oct 5 - Nov 15	Mule deer <b>only</b> , Short range weapons <b>only</b>			

<sup>&</sup>lt;sup>a</sup> This hunt includes other units or parts of other units.
<sup>b</sup> This hunt includes only a portion of this unit.



	2024 LAP Controlled Hunts Archery Only Deer - Archery Permit Required						
Hunt No.	Controlled Hunt Areas	Tags	Season Dates	Notes			
1358	11A	8	Aug 30 - Sep 30	Either sex, Very limited access because of private property			
1359	21-1 <sup>a</sup> (see pg 13)	1	Aug 1 - Sep 30	Antlered <b>only</b> , Motorized Hunting Rule Applies in Units 29, 30, 30A, See Page 3			
1360	22	3	Aug 15 - Sep 30	Either sex			
1361	39-2 <sup>b</sup> (see pg 14)	6	Nov 16 - Dec 16	Either sex, Roads on Boise River WMA closed to motorized travel			
1362	40	5	Aug 15 - Sep 30	Antlered <b>only</b>			
1363	41-1 <sup>a</sup> (see pg 14)	3	Aug 15 - Sep 30	Antlered <b>only</b>			
1364	43-1 <sup>a</sup> (see pg 14)	5	Aug 15 - Sep 30	Either sex			
1365	44	5	Aug 15 - Sep 14	Antlered <b>only</b>			
1366	45	3	Aug 15 - Sep 14	Antlered <b>only</b> , Motorized Hunting Rule Applies, See page 3			
1367	52	1	Aug 15 - Sep 14	Antlered <b>only</b> , Motorized Hunting Rule Applies, See page 3			

	2024 LAP Controlled Hunts Muzzleloader Only Deer - Muzzleloader Permit Required							
Hunt No.	Controlled Hunt Areas	Tags	Season Dates	Notes				
1368	22	2	Oct 1 - Oct 9	Antlered <b>only</b>				
1369	29-1 <sup>a</sup> (see pg 13)	6	Nov 25 - Dec 9	Antlered <b>only</b> , Motorized Hunting Rule Applies, See Page 3				
1370	33-1 <sup>a</sup> (see pg 13)	15	Nov 10 - Nov 30	Antlered <b>only</b>				
1371	43	13	Oct 1 - Oct 9	Either sex				
1372	45	10	Oct 1 - Oct 14	Antlered <b>only</b> , Motorized Hunting Rule Applies, See Page 3				
1373	51-1 <sup>a</sup> (see pg 14)	5	Nov 1 - Nov 30	Antlered <b>only</b> , Motorized Hunting Rule Applies, See Page 3				
1374	52	3	Nov 1 - Nov 14	Antlered <b>only</b> , Motorized Hunting Rule Applies, See Page 3				
1375	52A (see pg 14)	8	Nov 10 - Nov 24	Either sex, Motorized Hunting Rule Applies, See Page 3				
1376	57	2	Nov 1 - Nov 14	Antlered <b>only</b>				
1377	68	2	Nov 16 - Nov 30	Antlered <b>only</b>				
1378	73A	2	Nov 16 - Nov 30	Antlered <b>only</b>				
1379	74	2	Nov 16 - Nov 30	Antlered <b>only</b>				

This hunt includes other units or parts of other units.
 This hunt includes only a portion of this unit.

	2024 LAP Controlled Hunts Extra Antlered Deer						
Hunt No.	Controlled Hunt Areas	Tags	Season Dates	Notes			
1380	14X	13	Oct 10 - Oct 31	White-tailed deer <b>only</b> , <b>Chronic Wasting Disease Transport Rules Apply and Testing Required, See Page 3</b>			
1381	14X	13	Nov 1 - Nov 20	White-tailed deer <b>only</b> , <b>Chronic Wasting Disease Transport Rules Apply and Testing Required, See Page 3</b>			

2024 LAP Controlled Hunts Extra Antlerless Deer						
Hunt No.	Controlled Hunt Areas	Tags	Season Dates	Notes		
			Aug 30 - Sep 30	Archery <b>only</b> , White-tailed deer <b>only</b> ,		
1382	1 1Vb ( 12)	80	Oct 10 - Dec 1	White-tailed deer <b>only</b>		
1362	1-1X <sup>b</sup> (see pg 13)	80	Dec 10 - Dec 24	Archery <b>only</b> , White-tailed deer <b>only</b>		
			Dec 25 - Dec 31	Muzzleloader only, White-tailed deer only		
			Aug 30 - Sep 30	Archery <b>only</b> , White-tailed deer <b>only</b> ,		
1202	2 1Vb ( 12)	30	Oct 10 - Dec 1	White-tailed deer <b>only</b>		
1383	2-1X <sup>b</sup> (see pg 13)	30	Dec 10 - Dec 24	Archery <b>only</b> , White-tailed deer <b>only</b>		
			Dec 25 - Dec 31	Muzzleloader <b>only</b> , White-tailed deer <b>only</b>		
			Aug 30 - Sep 30	Archery <b>only</b> , White-tailed deer <b>only</b> ,		
1204	2 1Vb ( 12)	15	Oct 10 - Dec 1	White-tailed deer <b>only</b>		
1384	3-1X <sup>b</sup> (see pg 13)		Dec 10 - Dec 24	Archery <b>only</b> , White-tailed deer <b>only</b>		
			Dec 25 - Dec 31	Muzzleloader <b>only</b> , White-tailed deer <b>only</b>		
			Aug 30 - Sep 30	Archery <b>only</b> , White-tailed deer <b>only</b> ,		
1205	5 1Vb ( 12)	10	Oct 10 - Dec 1	White-tailed deer <b>only</b>		
1385	5-1X <sup>b</sup> (see pg 13)	10	Dec 10 - Dec 24	Archery <b>only</b> , White-tailed deer <b>only</b>		
			Dec 25 - Dec 31	Muzzleloader <b>only</b> , White-tailed deer <b>only</b>		
1386	11-1X <sup>b</sup> (see pg 13)	5	Oct 10 - Dec 1			
1387	14X	18	Oct 10 - Nov 20	Mule deer <b>only, Chronic Wasting Disease Transport Rules Apply and Testing Required, See Page 3</b>		
1388	14X	25	Oct 10 - Nov 20	White-tailed deer <b>only, Chronic Wasting Disease Transport Rules Apply and Testing Required, See Page 3</b>		
1200	15 1Vb (a 12)	10	Aug 30 - Sep 30	Archery <b>only</b> , White-tailed deer <b>only</b>		
1389	15-1X <sup>b</sup> (see pg 13)	10	Oct 10 - Nov 20	White-tailed deer <b>only</b>		
1390	16-1X <sup>b</sup> (see pg 13)	15	Oct 10 - Nov 20	White-tailed deer <b>only</b>		

This hunt includes other units or parts of other units.
 This hunt includes only a portion of this unit.

#### Extra Antlerless Deer Controlled Hunt No. **Season Dates** Notes **Tags Hunt Areas** White-tailed deer only, 21-1X<sup>a</sup> (see pg 13) 1391 10 Aug 30 - Sep 30 Motorized Hunting Rule Applies in Units 29, 30, 30A, See Page 3 White-tailed deer only, 1392 21-1X<sup>a</sup> (see pg 13) 15 Oct 1 - Dec 31 Motorized Hunting Rule Applies in Units 29, 30, 30A, See Page 3 White-tailed deer only, 1393 36A-1X<sup>a</sup> (see pg 13) 10 Aug 30 - Sep 30 Motorized Hunting Rule Applies in Units 36, 37, 37A, See Page 3 White-tailed deer **only**, 1394 36A-1X<sup>a</sup> (see pg 13) 15 Oct 1 - Dec 31 Motorized Hunting Rule Applies in Units 36, 37, 37A, See Page 3 Aug 30 - Sep 30 Archery only, Private land only 1395 50-1X<sup>b</sup> (see pg 14) 4 Oct 1 - Nov 15 Private land only Aug 30 - Sep 30 Archery only, White-tailed deer only Oct 10 - Oct 31 White-tailed deer only, See note 1, Page 12 1396 60-1X<sup>a</sup> (see pg 14) 30 Nov 20 - Dec 19 White-tailed deer only, See note 1, Page 12 Archery only, White-tailed deer only, Motorized Hunting Rule Applies in Aug 30 - Sep 30 Units 66 & 69, See Page 3 White-tailed deer only, See notes 1, 3 & 4, Page 12, Oct 10 - Oct 31 1397 60A-1X<sup>a</sup> (see pg 14) 30 Motorized Hunting Rule Applies in Units 66 & 69, See Page 3 Archery only, White-tailed deer only, Nov 20 - Dec 19 Motorized Hunting Rule Applies in Units 66 & 69, See Page 3 Archery only, White-tailed deer only Aug 30 - Sep 30 1398 63AX Oct 10 - Oct 20 Short range weapons only, White-tailed deer only 20 Nov 1 - Dec 19 Archery only, White-tailed deer only 1399 68AX 5 Aug 30 - Dec 19 Archery only, White-tailed deer only, Very limited access

2024 LAP Controlled Hunts

#### Notes:

- 1. Short-range weapons only on CJ Strike, Chester Wetlands, Payette River, and Montour Wildlife Management Areas, and all of Units 63 and 63A.
- 2. Short-range weapons only on the islands in the Snake River.
- 3. Short-range weapons only in that portion of Unit 67 south and west of State Highway 26.
- 4. Short-range weapons only in that portion of Unit 60A south and east of the North (Henrys) Fork Snake River, and that portion within 1 mile north and west of the North Fork Snake River.

<sup>&</sup>lt;sup>a</sup> This hunt includes other units or parts of other units.

<sup>&</sup>lt;sup>b</sup> This hunt includes only a portion of this unit.

### **Deer Controlled Hunt Area Descriptions**

Please note that hunt areas are different for each species. For full text of legal description and boundaries for Game Management Units please refer to the 2024 Big Game Seasons and Rules brochure or visit, adminrules.idaho.gov/rules/current/13/130107.pdf

**Hunt Area 1-1** — All of Units 1, 2, 3, 4, 4A, 5, 6, 7 and 9.

**Hunt Area 1-1X** — That portion of Unit 1 on or within one mile of private agricultural lands **except** that portion of the Priest River drainage and that portion within the Pend Oreille River drainage downstream of Priest River is **CLOSED**. "Private agricultural lands" are defined as privately-owned lands dedicated to growing or storing plants for profit, either currently or in the most recent growing or grazing season, in the form of pasture or stored feed for animal production, croplands, nurseries, vineyards, or orchards, but which do not include private timberlands.

**Hunt Area 2-1X** — That portion of Unit 2 on or within one mile of private agricultural lands. "Private agricultural lands" are defined as privately-owned lands dedicated to growing or storing plants for profit, either currently or in the most recent growing or grazing season, in the form of pasture or stored feed for animal production, croplands, nurseries, vineyards, or orchards, but which do not include private timberlands. Farragut State Park and Farragut Wildlife Management Area are **closed**.

**Hunt Area 3-1X** — That portion of Unit 3 on or within one mile of private agricultural lands. "Private agricultural lands" are defined as privately-owned lands dedicated to growing or storing plants for profit, either currently or in the most recent growing or grazing season, in the form of pasture or stored feed for animal production, croplands, nurseries, vineyards, or orchards, but which do not include private timberlands.

**Hunt Area 5-1X** — That portion of Unit 5 on or within one mile of private agricultural lands. "Private agricultural lands" are defined as privately-owned lands dedicated to growing or storing plants for profit, either currently or in the most recent growing or grazing season, in the form of pasture or stored feed for animal production, croplands, nurseries, vineyards, or orchards, but which do not include private timberlands.

Hunt Area 8A — All of Unit 8A.

**Hunt Area 10A** — All of Unit 10A.

**Hunt Area 11** — All of Unit 11.

**Hunt Area 11-1X** — That portion of Unit 11 within one mile of cultivated fields and north of the following boundary: Beginning at the Nez Perce County/Lewis County line on U.S. Highway 95, then west and south on the Nez Perce County/Lewis County line to Soldiers Meadow Road, then west on Soldiers Meadow Road to Zaza Road, then north on Zaza Road to Waha Road, then north on Waha Road to Redbird Road, then west

on Redbird Road to the boundary of the Redbird Segment of Craig Mountain WMA, then north and west along the Redbird Segment Boundary to the Snake River.

Hunt Area 11A — All of Unit 11A.

**Hunt Area 13** — All of Unit 13.

Hunt Area 14 — All of Unit 14.

Hunt Area 14X — All of Unit 14.

**Hunt Area 15-1X** — That portion of Unit 15 on or within one mile of private agricultural lands and within the South Fork Clearwater River drainage downstream from and including the Earthquake Creek and Dump Creek drainages below milepost 12 on State Highway 14. "Private agricultural lands" are defined as privately-owned lands dedicated to growing or storing plants for profit, either currently or in the most recent growing or grazing season, in the form of pasture or stored feed for animal production, croplands, nurseries, vineyards, or orchards, but which do not include private timberlands.

**Hunt Area 16-1X** — That portion of Unit 16 on or within one mile of private agricultural lands, but excluding the Selway River drainage. "Private agricultural lands" are defined as privately-owned lands dedicated to growing or storing plants for profit, either currently or in the most recent growing or grazing season, in the form of pasture or stored feed for animal production, croplands, nurseries, vineyards, or orchards, but which do not include private timberlands.

Hunt Area 18 — All of Unit 18.

**Hunt Area 19A** — All of Unit 19A.

**Hunt Area 21-1** — All of Units 21, 21A, 28, 29, 30, 30A, 36, 36A, 36B, 37, and 37A.

**Hunt Area 21-1X** — All of Units 21, 21A, 28, 29, 30, and 30A.

**Hunt Area 22** — All of Unit 22.

**Hunt Area 23** — All of Unit 23.

Hunt Area 25 — All of Unit 25.

**Hunt Area 29-1** — All of Units 29 and 37A.

**Hunt Area 30A** — All of Unit 30A.

**Hunt Area 31** — All of Unit 31.

Hunt Area 32 — All of Unit 32.

**Hunt Area 32A** — All of Unit 32A.

**Hunt Area 33-1** — All of Units 33 and 35, and that portion of Unit 34 south and west of the Landmark-Stanley Road.

**Hunt Area 36A-1X** — All of Units 36A, 36B, 37 and 37A.

# **Deer Controlled Hunt Area Descriptions**

**Hunt Area 38-2** — All of Unit 38 except that portion of Unit 38 within the Lake Lowell Sector of the Deer Flat National Wildlife Refuge.

**Hunt Area 39** — All of Unit 39.

**Hunt Area 39-1** — All of Units 39 and 43.

**Hunt Area 39-2** — All of Unit 39 excluding the following: Beginning at the intersection of State Highway 21 and Interstate 84, east on State Highway 21 to Warm Springs Avenue, north and west on Warm Springs Avenue to the Highlands-Table Rock power line, north and west on the Highlands-Table Rock power line to State Highway 55/Unit 39 boundary, south and east on Unit 39 boundary to the point of beginning.

Hunt Area 40 — All of Unit 40.

Hunt Area 41 — All of Unit 41.

**Hunt Area 41-1** — All of Units 41 and 42.

Hunt Area 42 — All of Unit 42.

Hunt Area 43 — All of Unit 43.

**Hunt Area 43-1** — All of Unit 43 and 48.

Hunt Area 44 — All of Unit 44.

Hunt Area 45 — All of Unit 45.

Hunt Area 47 — All of Unit 47.

**Hunt Area 47-1** — All of Units 46 and 47.

Hunt Area 48 — All of Unit 48.

**Hunt Area 49** — All of Unit 49.

**Hunt Area 50-1** — That portion of Unit 50 west of U.S. Highway 93.

**Hunt Area 50-1X** — Private land within Unit 50.

**Hunt Area 51-1** — All of Unit 51 and that portion of Unit 50 east of U.S. Highway 93.

Hunt Area 52 — All of Unit 52.

**Hunt Area 52A** — All of Unit 52A. **Caution**: parts of the Craters of the Moon National Monument and Preserve are closed to hunting. For information visit:

nps.gov/crmo/learn/management/lawsandpolicies.htm

Hunt Area 54 — All of Unit 54.

**Hunt Area 55** — All of Unit 55. (Information about hunting in the City of Rocks National Reserve is available to permittees at the National Park Service office in Almo, online at **nps.gov/ciro/planyourvisit/things2do.htm** and Idaho Fish and Game offices.)

**Hunt Area 57** — All of Unit 57.

**Hunt Area 58-1** — All of Units 58, 59, and 59A.

**Hunt Area 60-1** — All of Units 60, 62A and that portion of Unit 60A beyond one mile north and west of the North (Henrys) Fork of the Snake River.

**Hunt Area 60-2** — All of Units 60, 61, and 62A.

**Hunt Area 60-1X** — All of Units 60, 61 and 62A.

**Hunt Area 60A-1X** — All of Units 60A, 62, 63, 64, 65, 66, 67 and 69.

Hunt Area 62 — All of Unit 62.

Hunt Area 63A — All of Unit 63A.

**Hunt Area 63AX** — All of Unit 63A.

Hunt Area 66 — All of Unit 66.

Hunt Area 67 — All of Unit 67.

Hunt Area 68 — All of Unit 68.

Hunt Area 68AX — All of Unit 68A.

Hunt Area 69 — All of Unit 69.

**Hunt Area 70** — All of Unit 70.

Hunt Area 73 — All of Unit 73.

**Hunt Area 73A** — All of Unit 73A.

Hunt Area 74 — All of Unit 74. Hunt Area 78 — All of Unit 78.





Improving mule deer habitat and mule deer hunting continue to be high priorities for Idaho Fish and Game. Through the department's Mule Deer Initiative, we continue to work with private landowners and land management agencies to:

- Protect and improve habitat
- · Improve mule deer numbers
- · Provide a variety of hunting opportunities

#### We're currently working with:

- The Bureau of Land Management and The Mule Deer Foundation to restore critical winter range.
- The Forest Service, including the Caribou-Targhee, Salmon-Challis, Sawtooth National Forests and Bureau of Land Management to restore aspen stands.
- The Idaho Transportation Department to create crossing structures to minimize deer/vehicle collisions.
- The Farm Service Agency and Natural Resources
   Conservation Service to improve hundreds of thousands of
   private land acres for wildlife across southeast Idaho.



# Shed Antler Gathering

It is a popular late-winter and spring activity that lets people enjoy time outdoors and bring home deer and elk antlers. Please remember deer and elk are still trying to survive the rigors of winter, and protecting them should always take priority over finding antlers. To protect our valuable wildlife, please do your antler hunting responsibly.

- Do not chase or harass deer, elk or other wildlife, and don't allow your dogs to chase or disturb wildlife. Even if the weather is warm and sunny, animals are still stressed from winter, especially the young ones.
- Wait until deer and elk have left winter range before hiking and searching for antlers.
- · If you encounter animals, leave the area and search elsewhere, or come back later.
- Check Fish and Game's website for seasonal antler gathering closures.

ATTENTION NONRESIDENTS: Beginning July 1, 2024, a nonresident must have a valid Idaho hunting license (excluding Small Game and Nongame Hunting Licenses) before searching for, collecting, possessing, or transporting antlers or horns shed from deer, elk, moose, or pronghorn originating in Idaho. Nonresidents under the age of twelve who are accompanied by a licensed nonresident, or an Idaho resident are not required to possess a hunting license.

idfg.idaho.gov

# Landowner Appreciation Program (LAP) Elk Controlled Hunts (1,756 Elk Tags)

Hunters: Please check Elk Controlled Hunt Area descriptions on pages 23 - 25. Hunt Areas may change annually.

# 2024 LAP Controlled Hunts Antlered Flk

	Antlered Elk						
Hunt No.	Controlled Hunt Areas	Tags	Season Dates	Notes			
2301	11	4	Oct 10 - Nov 3				
2302	18	11	Oct 10 - Nov 3	Chronic Wasting Disease Transport Rules Apply, See page 3			
2303	19A	1	Oct 1 - Oct 14				
2304	23	1	Oct 1 - Oct 14				
2305	29	18	Oct 1 - Oct 31	Motorized Hunting Rule Applies, See Page 3			
2306	30	15	Nov 1 - Nov 30	Motorized Hunting Rule Applies, See Page 3			
2307	30-1 <sup>a</sup> (see pg 24)	3	Oct 1 - Oct 14	Motorized Hunting Rule Applies, See Page 3			
2308	31	8	Oct 15 - Nov 8				
2309	36A-1 <sup>b</sup> (see pg 24)	6	Oct 1 - Oct 31	Motorized Hunting Rule Applies, See Page 3			
2310	36A-2 <sup>a</sup> (see pg 24)	12	Oct 1 - Oct 31	Motorized Hunting Rule Applies, See Page 3			
2311	37	10	Oct 1 - Oct 31	Motorized Hunting Rule Applies, See Page 3			
2312	37A	10	Oct 1 - Oct 31	Motorized Hunting Rule Applies, See Page 3			
2313	40	15	Oct 15 - Nov 24				
2314	41	6	Oct 1 - Oct 31				
2315	41	6	Nov 1 - Nov 30				
2316	42	4	Oct 15 - Nov 24				
2317	43	2	Oct 1 - Oct 14				
2318	43	13	Oct 15 - Nov 10				
2319	44	2	Oct 1 - Oct 14				
2320	44	20	Oct 15 - Nov 10				
2321	45	31	Oct 1 - Oct 31	Very limited access, Motorized Hunting Rule Applies, See Page 3			
2322	46	4	Dec 1 - Dec 31				
2323	46-1 <sup>a</sup> (see pg 25)	2	Oct 15 - Nov 30	Motorized Hunting Rule Applies in Unit 47, See Page 3			
2324	48	2	Oct 1 - Oct 14				
2325	48	15	Oct 15 - Nov 10				
2326	49	2	Oct 1 - Oct 14	Motorized Hunting Rule Applies, See Page 3			
2327	49	18	Oct 15 - Oct 31	Motorized Hunting Rule Applies, See Page 3			
2328	50-1 <sup>b</sup> (see pg 25)	6	Oct 15 - Oct 31	Motorized Hunting Rule Applies, See Page 3			
2329	51	1	Oct 1 - Oct 14	Motorized Hunting Rule Applies, See Page 3			
2330	51	13	Nov 1 - Nov 30	Motorized Hunting Rule Applies, See Page 3			
2331	52	5	Oct 1 - Oct 31	Motorized Hunting Rule Applies, See Page 3			
2332	52A-1 <sup>a</sup> (see pg 25)	25	Oct 1 - Nov 30	Motorized Hunting Rule Applies in Unit 52A, See Page 3			

<sup>&</sup>lt;sup>a</sup> This hunt includes other units or parts of other units.

b This hunt includes only a portion of this unit.

	2024 LAP Controlled Hunts Antlered Elk						
Hunt No.	Controlled Hunt Areas	Tags	Season Dates	Notes			
2333	54	2	Oct 15 - Nov 10				
2334	55-1 <sup>a</sup> (see pg 25)	13	Oct 1 - Oct 31	Motorized Hunting Rule Applies in Unit 56, See Page 3			
2335	58-1 <sup>a</sup> (see pg 25)	8	Nov 1 - Nov 30	Motorized Hunting Rule Applies, See Page 3			
2336	60-1 <sup>a</sup> (see pg 25)	4	Oct 1 - Oct 14				
2337	60-2 <sup>a</sup> (see pg 25)	12	Nov 1 - Nov 30				
2338	61	5	Nov 1 - Nov 10				
2339	66A-1 <sup>a</sup> (see pg 25)	5	Oct 1 - Oct 14	Motorized Hunting Rule Applies, See Page 3			
2340	66A-1 <sup>a</sup> (see pg 25)	35	Oct 15 - Oct 24	Motorized Hunting Rule Applies, See Page 3			
2341	70-1 <sup>a</sup> (see pg 25)	6	Oct 1 - Oct 14	Motorized Hunting Rule Applies in Units 70, 72 & 73, See Page 3			
2342	70-1 <sup>a</sup> (see pg 25)	63	Oct 15 - Oct 24	Motorized Hunting Rule Applies in Units 70, 72 & 73, See Page 3			
2343	75-1 <sup>a</sup> (see pg 25)	3	Oct 1 - Oct 14	Motorized Hunting Rule Applies, See Page 3			

	2024 LAP Controlled Hunts Antlerless Elk							
Hunt No.	Controlled Hunt Areas	Tags	Season Dates	Notes				
2344	1-1 <sup>b</sup> (see pg 23)	10	Aug 1 - Dec 31	On or within 1 mile of private agricultural lands				
2345	2-1 <sup>b</sup> (see pg 23)	3	Aug 1 - Dec 31	On or within 1 mile of private agricultural lands				
2346	3-1 <sup>b</sup> (see pg 23)	5	Aug 1 - Dec 31	On or within 1 mile of private agricultural lands				
2347	3-2 <sup>b</sup> (see pg 23)	5	Aug 1 - Dec 31	On or within 1 mile of private agricultural lands				
2348	5-1 <sup>b</sup> (see pg 23)	10	Oct 10 - Dec 31	On or within 1 mile of private agricultural lands				
2349	8-1 <sup>a</sup> (see pg 23)	3	Oct 20 - Dec 1					
2350	8-2 <sup>a</sup> (see pg 23)	10	Oct 20 - Dec 1					
2351	10A-1 <sup>b</sup> (See pg 23)	4	Aug 1 - Dec 31	Very limited access, most elk are on private property				
2352	11A	15	Oct 20 - Dec 31	Very limited access				
2353	13	25	Oct 10 - Nov 3	Very limited access because of few roads and private property				
2354	18	15	Oct 1 - Oct 25	Chronic Wasting Disease Transport Rules Apply, See page 3				
2355	19A	3	Oct 15 - Nov 8					
2356	19A-1 <sup>b</sup> (see pg 23)	3	Aug 30 - Oct 31					
2357	21A	8	Nov 15 - Dec 15					
2358	22-1 <sup>a</sup> (see pg 23)	20	Oct 25 - Nov 10					
2359	22-1 <sup>a</sup> (see pg 23)	20	Nov 11 - Nov 30					

This hunt includes other units or parts of other units.
 This hunt includes only a portion of this unit.

## 2024 LAP Controlled Hunts Antlerless Elk

	Antlerless Elk					
Hunt No.	Controlled Hunt Areas	Tags	Season Dates	Notes		
2360	23-1 <sup>b</sup> (see pg 23)	5	Oct 1 - Oct 14			
2361	23-1 <sup>b</sup> (see pg 23)	3	Oct 15 - Nov 8			
2362	23-2 <sup>b</sup> (see pg 23)	8	Oct 5 - Nov 5	Very limited access		
2363	23-2 <sup>b</sup> (see pg 23)	3	Dec 1 - Dec 31	Very limited access		
2364	23-3 <sup>b</sup> (see pg 23)	4	Oct 15 - Nov 8	Very limited access		
2365	23-3 <sup>b</sup> (see pg 23)	3	Dec 1 - Dec 31	Very limited access		
2366	24-1 <sup>b</sup> (see pg 23)	15	Oct 15 - Nov 8			
2367	24-2 <sup>b</sup> (see pg 24)	8	Oct 15 - Nov 8			
2368	29	4	Nov 1 - Nov 20	Motorized Hunting Rule Applies, See Page 3		
2369	30	8	Dec 1 - Dec 15	Motorized Hunting Rule Applies, See Page 3		
2370	31	13	Oct 15 - Oct 31			
2371	31	10	Nov 1 - Nov 14			
2372	32A-1 <sup>b</sup> (see pg 24)	5	Dec 1 - Dec 30	Motorized Hunting Rule Applies, See Page 3		
2373	36-1 <sup>b</sup> (see pg 24)	10	Oct 1 - Oct 9	Portion of Unit <b>only</b> , See Hunt Planner or contact Salmon Regional Office for map of Hunt Area		
2374	36B-1 <sup>b</sup> (see pg 24)	10	Nov 1 - Dec 31	Portion of Unit <b>only</b> , Outside the National Forest Boundary, See Hunt Planner or contact Salmon Regional Office for map of Hunt Area		
2375	37	6	Nov 1 - Nov 20	Motorized Hunting Rule Applies, See Page 3		
2376	37	10	Dec 10 - Dec 31	Motorized Hunting Rule Applies, See Page 3		
2377	37A	5	Dec 10 - Dec 31	Motorized Hunting Rule Applies, See Page 3		
2378	39-1 <sup>b</sup> (see pg 24)	65	Oct 5 - Oct 31			
2379	39-2 <sup>a</sup> (see pg 24)	50	Oct 5 - Oct 31			
2380	40-1 <sup>a</sup> (see pg 24)	38	Oct 15 - Nov 24			
2381	41	8	Dec 1 - Dec 31			
2382	43-1 <sup>a</sup> (see pg 25)	10	Oct 15 - Nov 10			
2383	44	15	Oct 15 - Nov 10			
2384	46	8	Nov 15 - Dec 31			
2385	48-1 <sup>b</sup> (see pg 25)	25	Oct 15 - Nov 14			
2386	48-2 <sup>b</sup> (see pg 25)	20	Oct 15 - Nov 14			
2387	48-3 <sup>a</sup> (see pg 25)	3	Aug 1 - Aug 29			
2388	51	15	Dec 10 - Dec 31	Motorized Hunting Rule Applies, See Page 3		
2389	54	20	Oct 15 - Nov 10			
2390	55-2 <sup>a</sup> (see pg 25)	5	Aug 1 - Aug 29			
2391	56	20	Oct 25 - Nov 15			
2392	58	20	Nov 1 - Nov 30	Motorized Hunting Rule Applies, See Page 3		
2393	59-1 <sup>a</sup> (see pg 25)	25	Nov 1 - Nov 30	Motorized Hunting Rule Applies, See Page 3		
2394	60-1 <sup>a</sup> (See pg 25)	40	Oct 25 - Nov 9			

This hunt includes other units or parts of other units.
 This hunt includes only a portion of this unit.

	2024 LAP Controlled Hunts Antlerless Elk						
Hunt No.	Controlled Hunt Areas	Tags	Season Dates	Notes			
2395	60-2 <sup>a</sup> (see pg 25)	30	Nov 10 - Nov 30				
2396	62-1 <sup>a</sup> (See pg 25)	10	Oct 15 - Nov 14				
2397	66-2 <sup>a</sup> (see pg 25)	40	Nov 1 - Nov 15	Motorized Hunting Rule Applies, See Page 3			
2398	66-2 <sup>a</sup> (see pg 25)	40	Nov 16 - Nov 30	Motorized Hunting Rule Applies, See Page 3			
2399	66A	5	Oct 25 - Nov 5				
2400	67-1 <sup>b</sup> (see pg 25)	4	Oct 22 - Dec 14	Very limited access, Portion of Unit <b>only</b>			
2401	68	13	Oct 15 - Oct 31				
2402	76	70	Oct 25 - Nov 15	Motorized Hunting Rule Applies, See Page 3			
2403	76-1 <sup>a</sup> (see pg 25)	10	Nov 16 - Dec 31	Motorized Hunting Rule Applies, See Page 3			

	2024 LAP Controlled Hunts Either-Sex Elk					
Hunt No.	Controlled Hunt Areas	Tags	Season Dates	Notes		
2404	1-2ª (See pg 23)	3	Aug 30 - Dec 1	Caution: season overlaps some archery and muzzleloader hunts		
2405	13	34	Oct 10 - Nov 3	Very limited access because of few roads and private property		
2406	31	5	Oct 1 - Oct 14			
2407	39-3 <sup>b</sup> (see pg 24)	5	Oct 27 - Nov 9	Very limited access		
2408	52	3	Dec 1 - Dec 31	Motorized Hunting Rule Applies, See Page 3		
2409	60A	13	Aug 1 - Sep 30	Short range weapons <b>only</b> in portion of Unit 60A, See note 1, Page 21		
2410	62-1 <sup>a</sup> (see pg 25)	4	Nov 1 - Nov 14			
2411	63	20	Aug 31 - Nov 30	Short range weapons <b>only</b> on Mud Lake WMA, Portions of this hunt area are located within Idaho National Laboratory lands, See Note 2, Page 21		

This hunt includes other units or parts of other units.
 This hunt includes only a portion of this unit.

	2024 LAP Controlled Hunts Archery Only Elk - Archery Permit Required					
Hunt No.	Controlled Hunt Areas	Tags	Season Dates	Notes		
2412	18	4	Aug 30 - Sep 30	Antlered <b>only</b> , <b>Chronic Wasting Disease Transport Rules Apply, See page 3</b>		
2413	39	5	Aug 30 - Sep 30	Antlered <b>only, Caution</b> : an "any weapon" elk hunt will be open at the same time in this hunt area		
2414	40-1 <sup>a</sup> ( see pg 24)	6	Sep 15 - Oct 14	Antlered <b>only, Caution</b> : an "any weapon" elk hunt will be open at the same time in this hunt area		
2415	44	3	Aug 30 - Sep 30	Antlered <b>only</b>		
2416	45-1 <sup>a</sup> (see pg 25)	6	Aug 30 - Sep 30	Antlered <b>only</b> , Motorized Hunting Rule Applies, See Page 3		
2417	46-1 <sup>a</sup> (see pg 25)	1	Aug 30 - Sep 30	Antlered <b>only</b> , Motorized Hunting Rule Applies in Unit 47, See Page 3		
2418	54	2	Aug 30 - Sep 24	Antlered <b>only</b>		

	2024 LAP Controlled Hunts Muzzleloader Only Elk - Muzzleloader Permit Required					
Hunt No.	Controlled Hunt Areas	Tags	Season Dates	Notes		
2419	22	15	Dec 1 - Dec 31	Antlerless <b>only</b>		
2420	30A	5	Nov 1 - Nov 30	Either sex, Motorized Hunting Rule Applies, See Page 3		
2421	33-1 <sup>a</sup> (see pg 24)	3	Nov 10 - Nov 30	Antlerless <b>only</b>		
2422	33-2 <sup>a</sup> (see pg 24)	5	Nov 10 - Nov 30	Antlered <b>only</b>		
2423	36A-1 <sup>b</sup> (see pg 24)	3	Nov 1 - Nov 30	Either Sex, Motorized Hunting Rule Applies, See Page 3		
2424	36A-2 <sup>a</sup> (see pg 24)	13	Nov 1 - Nov 30	Either Sex, Motorized Hunting Rule Applies, See Page 3		
2425	39	5	Aug 30- Sep 30	Antlered <b>only, Caution</b> : an "any weapon" elk hunt will be open at the same time in this hunt area		
2426	39	55	Sep 8 - Sep 30	Antlerless <b>only</b> , <b>Caution</b> : an "any weapon" elk hunt will be open at the same time in this hunt area		
2427	46-1 <sup>a</sup> (see pg 25)	1	Oct 1 - Oct 14	Antlered <b>only</b> , Motorized Hunting Rule Applies in Unit 47, See Page 3		
2428	48	8	Nov 15 - Nov 30	Either sex		
2429	49	8	Nov 1 - Nov 14	Either Sex, Motorized Hunting Rule Applies, See Page 3		
2430	50-1 <sup>b</sup> (see pg 25)	5	Oct 1 - Oct 14	Either Sex		
2431	54	2	Sep 25 - Oct 14	Antlered <b>only</b>		

This hunt includes other units or parts of other units.
 This hunt includes only a portion of this unit.

	2024 LAP Controlled Hunts Muzzleloader Only Elk - Muzzleloader Permit Required					
Hunt No.	Controlled Hunt Areas	Tags	Season Dates	Notes		
2432	55-2 <sup>a</sup> (see pg 25)	3	Nov 1 - Nov 14	Antlered <b>only</b>		
2433	61	20	Nov 11 - Dec 9	Either sex		
2434	64-1 <sup>a</sup> (see pg 25)	4	Oct 1 - Oct 9	Antlered <b>only</b>		
2435	66-1 <sup>a</sup> (see pg 25)	5	Oct 1 - Oct 9	Either Sex, Motorized Hunting Rule Applies, See Page 3		
2436	70-1 <sup>a</sup> (see pg 25)	13	Nov 16 - Nov 30	Either sex		

2024 LAP Controlled Hunts Extra Antlerless Elk					
Hunt No.	Controlled Hunt Areas	Tags	Season Dates	Notes	
2437	24X	3	Dec 1 - Dec 20	Short range weapons <b>only</b> , Very limited access, most elk are on private property	
2438	32-1X <sup>b</sup> (see pg 24)	15	Nov 16 - Dec 31	See Note 3, Page 21, Very limited access, most elk are on private property, Motorized Hunting Rule Applies, See Page 3	
2439	32A-2X <sup>b</sup> (see pg 24)	5	Dec 1 - Dec 31	Short range weapons <b>only</b> , Very limited access, most elk are on private property, Motorized Hunting Rule Applies, See Page 3	
2440	36AX	20	Dec 1 - Dec 31	Motorized Hunting Rule Applies, See Page 3	
2441	63X	5	Aug 1 - Oct 31	Portions of this hunt area are located within Idaho National Laboratory lands, See Note 2, Page 21	
2442	63X	5	Nov 1 - Dec 31	Portions of this hunt area are located within Idaho National Laboratory lands, See Note 2, Page 21	
2443	74X	8	Dec 1 - Dec 15		
2444	74X	8	Dec 16 - Dec 31		
2445	76-1X <sup>b</sup> (see pg 25)	5	Dec 1 - Dec 15	Private land <b>only</b>	
2446	76-1X <sup>b</sup> (see pg 25)	5	Dec 16 - Dec 31	Private land <b>only</b>	

#### Note:

- 1. Short range weapons only in that portion of Unit 60A south and east of the North (Henry's) Fork Snake River, and that portion within 1 mile north and west of the North Fork Snake River.
- 2. Portions of this hunt area are located within Idaho National Laboratory (INL) lands. **INL lands that are open to hunting require an INL permit which can be obtained at the Upper Snake Regional Office.**
- 3. Short range weapons only on Payette River and Montour Wildlife Management Areas.

<sup>&</sup>lt;sup>a</sup> This hunt includes other units or parts of other units.

<sup>&</sup>lt;sup>b</sup> This hunt includes only a portion of this unit.

2025 LAP Controlled Hunts Extra Antlerless Elk					
Hunt No.	Controlled Hunt Areas	Tags	Season Dates	Notes	
2510*	36A-1X <sup>b</sup> (see pg 24)	5	Jan 1 - Jan 31	Portion of Unit <b>only</b> , See Hunt Planner or contact the Salmon Regional Office for map of Hunt Area	
2511*	41X	10	Jan 1 - Jan 31		
2512*	41X	10	Feb 1 - Feb 28		
2513*	51-1X <sup>b</sup> (see pg 25)	3	Jan 1 - Feb 15		
2514*	63-1X <sup>a</sup> (see pg 25)	5	Jan 1 - Feb 15	Short range weapons <b>only</b> on Mud Lake WMA, Portions of this hunt area are located within Idaho National Laboratory lands, See Note 2, Page 21	
2515*	76X	5	Jan 1 - Jan 15		
2516*	76X	5	Jan 16 - Jan 31		

<sup>\*</sup>These are 2025 hunts. Hunters must purchase a 2025 hunting license, or have a multiyear license valid for 2025, before they can pick up these tags. Hunting licenses for 2025 will go on sale December 1, 2024.



This hunt includes other units or parts of other units.
 This hunt includes only a portion of this unit.

### Elk Controlled Hunt Area Descriptions

Please note that hunt areas are different for each species. For full text of legal description and boundaries for Game Management Units please refer to the 2024 Big Game Seasons and Rules brochure or visit, adminrules.idaho.gov/rules/current/13/130107.pdf

**Hunt Area 1-1** — That portion of Unit 1 on or within one mile of private agricultural lands within Boundary County. "Private agricultural lands" are defined as privately-owned lands dedicated to growing or storing plants for profit, either currently or in the most recent growing or grazing season, in the form of pasture or stored feed for animal production, croplands, nurseries, vineyards, or orchards, but which do not include private timberlands.

**Hunt Area 1-2** — All of Units 1, 2, 3, 4, 4A, 5, 6, 7 and 9.

**Hunt Area 2-1** — That portion of Unit 2 on or within one mile of private agricultural lands. "Private agricultural lands" are defined as privately-owned lands dedicated to growing or storing plants for profit, either currently or in the most recent growing or grazing season, in the form of pasture or stored feed for animal production, croplands, nurseries, vineyards, or orchards, but which do not include private timberlands.

**Hunt Area 3-1** — That portion of Unit 3, that is north of Interstate 90 on or within one mile of private agricultural lands. "Private agricultural lands" are defined as privately-owned lands dedicated to growing or storing plants for profit, either currently or in the most recent growing or grazing season, in the form of pasture or stored feed for animal production, croplands, nurseries, vineyards, or orchards, but which do not include private timberlands.

**Hunt Area 3-2** — That portion of Unit 3 that is south of Interstate 90 on or within one mile of private agricultural lands within the following boundary: beginning at 4th of July Pass on Interstate 90 take Forest Service Road 614 south to East Blue Lake Road, then south on Thompson Creek to Coeur d'Alene River then follow Coeur d'Alene River east to Evans Creek, then south to East Rainy Hill Road, then east to State Highway 3, then south on State Highway 3 to Mission Point on the St Joe River then follow east shoreline of Round and Coeur d'Alene Lakes to Interstate 90 then to point of beginning. "Private agricultural lands" are defined as privately-owned lands dedicated to growing or storing plants for profit, either currently or in the most recent growing or grazing season, in the form of pasture or stored feed for animal production, croplands, nurseries, vineyards, or orchards, but which do not include private timberlands.

**Hunt Area 5-1** — That portion of Unit 5 on or within one mile of private agricultural lands. "Private agricultural lands" are defined as privately-owned lands dedicated to growing or storing plants for profit, either currently or in the most recent growing or grazing season, in the form of pasture or stored feed for animal production, croplands, nurseries, vineyards, or orchards, but which do not include private timberlands.

**Hunt Area 8-1** — Those portions of Units 8 and 8A north of the following line: Beginning at the western boundary of Unit 8 at its junction with State Highway 8, then east on Highway 8 to State Highway 9, then northwest on Highway 9 to State Highway 6, then north on Highway 6 to the Unit 8A boundary.

**Hunt Area 8-2** — Those portions of Units 8 and 8A south of the following line: Beginning at the western boundary of Unit 8 at its junction with State Highway 8, then east on Highway 8 to Forest Service Road 1963 at Helmer, then south and east on Forest Service Road 1963 to Long Meadow Creek, then southeast along Long Meadow Creek to Dworshak Reservoir, then east along the shoreline of Dworshak Reservoir to the Unit 8A boundary at Dent Bridge.

**Hunt Area 10A-1** — That portion of Unit 10A west of the Clearwater National Forest boundary, south of Forest Service Road 250, south of State Highway 11 from Pierce to Weippe, and Jim Ford Creek from Weippe to its junction with the Clearwater River.

Hunt Area 11 — All of Unit 11.

**Hunt Area 11A** — All of Unit 11A.

**Hunt Area 13** — All of Unit 13.

**Hunt Area 18** — All of Unit 18.

Hunt Area 19A — All of Unit 19A.

**Hunt Area 19A-1** — That portion of Unit 19A that drains into the South Fork Salmon River downstream of the South Fork Guard Station Road (Forest Service Road 340).

**Hunt Area 21A** — All of Unit 21A.

Hunt Area 22 — All of Unit 22.

**Hunt Area 22-1** — All of Units 22 and 32A.

**Hunt Area 23** — All of Unit 23.

**Hunt Area 23-1** — That portion of Unit 23 within the Little Salmon River drainage, upstream from and including the Boulder Creek drainage on the west side of the Little Salmon River; and upstream from but excluding the Hazard Creek drainage on the east side of the Little Salmon River.

**Hunt Area 23-2** — That portion of Unit 23 west of U.S. 95 and north of, but excluding, the Boulder Creek drainage.

**Hunt Area 23-3** — That portion of Unit 23 east of U.S. 95 which drains into the Little Salmon River downstream of and including the Hazard Creek Drainage, and that portion of Unit 23 which drains into the main Salmon River.

**Hunt Area 24-1** — That portion of Unit 24 within the following boundary: Beginning at the junction of State Highway 55 and the Warm Lake Road, then east along Warm Lake Road to the Unit 24/25 boundary, then north along the Unit 24/25/19A boundary to the intersection of the Unit 24/19A/23 boundaries, then south along the Unit 24/23/32A boundary to Forest Service Road 186 at No Business Saddle,

# **Elk Controlled Hunt Area Descriptions**

then southeast on Forest Service Road 186 to West Mountain Road, then south on West Mountain Road to Tamarack Falls Road, then east on Tamarack Falls Road to Norwood Road, then north on Norwood Road to West Roseberry Road, then east on West Roseberry Road to State Highway 55, then south on State Highway 55 to the point of beginning. Except Short Range Weapons only in that portion within the following boundary: Beginning in McCall at the junction of State Highway 55 and Boydstun Street, then south on Boydstun Street to West Valley Road, then west and south along West Valley Road and west Mountain Road to Tamarack Falls Road, then east on Tamarack Falls Road to Norwood Road, then north on Norwood Road to West Roseberry Road, then east on West Roseberry Road to State Highway 55, then south on State Highway 55 to Farm-to-Market Road then north on Farm-to-Market Road, to Elo Road, then west on Elo Road to State Highway 55, then north on State Highway 55 to the point of beginning.

**Hunt Area 24-2** — That portion of Unit 24 within the following boundary: Beginning north of Cascade at the junction of State Highway 55 and Warm Lake Road, then north on Highway 55 to West Roseberry Road, then west on West Roseberry Road to Norwood Road, then south on Norwood Road to Tamarack Falls Road, then west on Tamarack Falls Road to West Mountain Road, then north on West Mountain Road to Forest Service Road 186, then northwest on Forest Service Road 186 to No Business Saddle, then south along the Unit 24/32A unit boundary to the intersection of the Unit 24/32A/33 boundaries at Smith's Ferry, then north along the Unit 24/33/25 boundary to Warm Lake Road, then west on Warm Lake Road to the point of beginning. Except Short Range Weapons only within the following boundary: Beginning in Donnelly at the junction of State Highway 55 and West Roseberry Road, then west on West Roseberry Road to Norwood Road, then south on Norwood Road to Tamarack Falls Road, then west on Tamarack Falls Road to West Mountain Road, then south on West Mountain Road to Cabarton Road, then north on Cabarton Road to State Highway 55, then north on State Highway 55 to the point of beginning.

Hunt Area 24X — All of Unit 24.

Hunt Area 29 — All of Unit 29.

**Hunt Area 30** — All of Unit 30.

**Hunt Area 30-1** — All of Units 30, 30A, 58, 59, and 59A.

**Hunt Area 30A** — All of Unit 30A.

Hunt Area 31 — All of Unit 31.

**Hunt Area 32-1X** — That portion of Unit 32 west of the following boundary: Beginning at the Unit 32/38 boundary in Emmett, then north on Highway 52 to the VanDussen Road, then north on the VanDussen Road to the Fourmile Road, then north on the Fourmile Road (which travels along Fourmile Creek) to the Riley Butte Road, then north on the Riley Butte Road to the North Crane Creek Road, then north on the North Crane Creek Road to the Indian Valley Road, then north on the Indian Valley Road to Highway 95. Map will be available at the Southwest and McCall regional offices.

**Hunt Area 32A-1** — That portion of Unit 32A that drains into the Weiser River upstream from and including the Middle Fork Weiser River drainage.

**Hunt Area 32A-2X** — That portion of Unit 32A that drains into the Payette River drainage and that portion of Unit 32A that drains into the Weiser River drainage downstream from but excluding the Middle Fork Weiser River drainage.

**Hunt Area 33-1** — All of Units 33, 34, 35, and 36.

**Hunt Area 33-2** — All of Units 33 and 35 and that portion of Unit 34 south and west of the Landmark-Stanley Road.

**Hunt Area 36-1** — That portion of Unit 36 east and south of State Highway 75.

**Hunt Area 36A-1** — That portion of Unit 36A west of the East Fork of the Salmon River and that portion east of the East Fork of the Salmon River upstream from and including the West Pass Creek drainage.

**Hunt Area 36A-2** — That portion of Unit 36A east of the East Fork of the Salmon River downstream from but excluding the West Pass Creek drainage, and that portion of Unit 50 north of Trail Creek Road and west of U.S. Highway 93, and that portion of Unit 50 north of the Doublespring Pass Road east of U.S. Highway 93.

**Hunt Area 36AX** — All of Unit 36A.

**Hunt Area 36A-1X** — That portion of Unit 36A north of the following boundary. Starting at the junction of Highway 93 and Spar Canyon Road. West on Spar Canyon road to the junction with Powerline Road. North on Powerline Road to the Malm Gulch Road. Then continuing north on the Malm Gulch road to its junction with Highway 75 and the unit boundary. See Hunt Planner or contact Salmon Regional Office for map of hunt area.

**Hunt Area 36B-1** — That portion of Unit 36B, outside the national forest administrative boundary starting from and including the Challis Creek drainage to and including the Garden Creek drainage.

**Hunt Area 37** — All of Unit 37.

Hunt Area 37A — All of Unit 37A.

**Hunt Area 39** — All of Unit 39.

**Hunt Area 39-1** — That portion of Unit 39 south and east of State Highway 21.

**Hunt Area 39-2** — That portion of Unit 39 north and west of State Highway 21 and that portion of Unit 33 west of Alder Creek Road (Forest Service Road 615) and south of Highway 17.

**Hunt Area 39-3** — That portion of Unit 39 south and east of Blacks Creek Road and south of South Fork of Boise River.

Hunt Area 40 — All of Unit 40.

**Hunt Area 40-1** — All of Units 40 and 42 and that portion of Unit 41 west of Highway 51.

**Hunt Area 41** — All of Unit 41.

Hunt Area 41X — All of Unit 41.

# **Elk Controlled Hunt Area Descriptions**

Hunt Area 42 — All of Unit 42.

Hunt Area 43 — All of Unit 43.

**Hunt Area 43-1** — Those portions of Units 43 and 44 west of the Pine-Featherville Road (County Road 61) and Rocky Bar Road (County Road 156).

Hunt Area 44 — All of Unit 44.

**Hunt Area 45** — All of Unit 45.

**Hunt Area 45-1** — All of Units 45 and 52.

Hunt Area 46 — All of Unit 46.

**Hunt Area 46-1** — All of Units 46 and 47.

Hunt Area 48 — All of Unit 48.

**Hunt Area 48-1** — That portion of Unit 48 north of Trail Creek and the Ketchum-Warm Springs Creek-Dollarhide Summit Road.

**Hunt Area 48-2** — That portion of Unit 48 south of the Ketchum-Warm Springs Creek-Dollarhide Summit Road.

**Hunt Area 48-3** — That portion of Unit 48 south and east of the following boundary: Beginning at the junction of the Deer Creek Road and State Highway 75, then west on the Deer Creek Road (Forest Service Road 097) to the Deer Creek Trail (Forest Service Trail 158), then west on the Deer Creek Trail to the Curran Creek Trail (Forest Service Trail 160), then southwest on the Curran Creek Trail to the Unit 44/48 boundary, and that portion of Unit 44 east of Willow Creek and south and east of Little Beaver Creek and Princess Mine Road.

Hunt Area 49 — All of Unit 49.

**Hunt Area 50-1** — That portion of Unit 50 south of the Doublespring Pass Road east of U.S. Highway 93, and that portion south of the Trail Creek Road west of U.S. Highway 93.

**Hunt Area 51** — All of Unit 51.

**Hunt Area 51-1X** — Those portions of Unit 51 that are outside the National Forest System Boundary on or within one mile of private agricultural lands. The National Forest System Boundary is a legislatively set boundary — it is not necessarily the boundary of Forest Service property. State, private and other lands within the National Forest System Boundary are not open to hunting during this season. (Please refer to a U.S. Forest Service map for the location of this boundary.) "Private agricultural lands" are defined as privately-owned lands that are used for growing or storing plants for profit, in the form of pasture or stored feed for animal production, croplands, nurseries, vineyards, or orchards, but which do not include private timberlands.

Hunt Area 52 — All of Unit 52.

**Hunt Area 52A-1** — All of Units 52A and 68. **Caution:** parts of the Craters of the Moon National Monument and Preserve are closed to hunting. For information visit: nps.gov/crmo/learn/management/lawsandpolicies.htm

Hunt Area 54 — All of Unit 54.

**Hunt Area 55-1** — All of Units 55, 56 and 57.

**Hunt Area 55-2** — All of Units 55 and 57.

Hunt Area 56 — All of Unit 56.

Hunt Area 58 — All of Unit 58.

**Hunt Area 58-1** — All of Units 58, 59, and 59A.

**Hunt Area 59-1** — All of Units 59 and 59A.

**Hunt Area 60-1**—All of Units 60, 61, and 62A.

Hunt Area 60-2 — All of Units 60 and 60A.

**Hunt Area 60A** — All of Unit 60A.

**Hunt Area 61** — All of Unit 61.

**Hunt Area 62-1** — All of Units 62, 62A, and that portion of Unit 65 east of State Highway 33.

Hunt Area 63 — All of Unit 63

**Hunt Area 63X** — All of Unit 63.

**Hunt Area 63-1X** — That portion of Unit 63 north of US Highway 20, excluding the Camas National Wildlife Refuge which is closed and including those portions of Units 59 and 59A that are within 1 mile north of State Highway 22.

**Hunt Area 64-1** — All of Units 64, 65 and 67.

**Hunt Area 66-1** — All of Units 66 and 69.

**Hunt Area 66-2** — All of Units 66, 66A, and 69.

Hunt Area 66A — All of Unit 66A.

Hunt Area 66A-1 — All of Units 66A and 76.

**Hunt Area 66A-1X** — Private land within Unit 66A

**Hunt Area 67-1** — That portion of Unit 67 south and east of the following boundary, beginning at the US 26 bridge over the South Fork of the Snake River, then east on US 26 to Traughber Road, then north on Traughber Road to US 31, then north on US 31 to the Unit 67 boundary.

Hunt Area 68 — All of Unit 68.

**Hunt Area 70-1** — All of Units 70, 71, 72, 73, 73A, and 74

**Hunt Area 72-1X** — Private land within Unit 72

Hunt Area 74X — All of Unit 74.

**Hunt Area 75-1** — All of Units 75, 77, and 78.

Hunt Area 76 — All of Unit 76.

**Hunt Area 76-1** — That portion of Unit 66A within the following boundary: Beginning at the Wyoming-Idaho border and Jackknife Road, then west on Jackknife Road, then south on the Cabin Creek-Haderlie Ridge Trail (Forest Service Trail 460) to the intersection of State Highway 34, then east to the Wyoming border, then north to the Jackknife Road; and that portion of Unit 76 within the following boundary: Beginning at the intersection of State Highway 34 and the Idaho-Wyoming border, then west approximately four miles to the mouth of the South Fork of Tincup Creek and Forest Service Trail 008, then south on Trail 008 to the Stump Creek Road, then south and east along Stump Creek Road to the Idaho-Wyoming border, then north along the Idaho-Wyoming border to the junction of State Highway 34.

**Hunt Area 76X** — All of Unit 76.

**Hunt Area 76-1X** — Private land within Unit 76.

# Landowner Appreciation Program (LAP) Pronghorn Controlled Hunts (203 Pronghorn Tags)

Hunters: Please check Pronghorn Controlled Hunt Area descriptions on page 28.
Hunt Areas may change annually.

## 2024 LAP Controlled Hunts Either Sex Pronghorn

	Either Sex Pronghorn						
Hunt No.	Controlled Hunt Areas	Tags	Season Dates	Notes			
4301	29-1 <sup>b</sup> (see pg 28)	4	Sep 25 - Oct 24	Motorized Hunting Rule Applies, See Page 3			
4302	30-1 <sup>a</sup> (see pg 28)	3	Sep 25 - Oct 24	Motorized Hunting Rule Applies in Unit 30, See Page 3			
4303	36B-1 <sup>a</sup> (see pg 28)	1	Sep 25 - Oct 24				
4304	37-1 <sup>a</sup> (see pg 28)	6	Sep 25 - Oct 24	Motorized Hunting Rule Applies, See Page 3			
4305	38-1 <sup>b</sup> (see pg 28)	1	Sep 25 - Oct 24				
4306	39	4	Sep 25 - Oct 24				
4307	40	8	Sep 25 - Oct 24				
4308	41-1 <sup>a</sup> (see pg 28)	20	Sep 25 - Oct 24				
4309	44-1 <sup>a</sup> (see pg 28)	8	Sep 25 - Oct 24	Motorized Hunting Rule Applies in Unit 45, See Page 3			
4310	45-1 <sup>b</sup> (see pg 28)	4	Sep 25 - Oct 24	Motorized Hunting Rule Applies, See Page 3			
4311	46	6	Sep 25 - Oct 24				
4312	49	3	Sep 25 - Oct 24	Motorized Hunting Rule Applies, See Page 3			
4313	50 (see pg 28)	8	Sep 25 - Oct 24	Motorized Hunting Rule Applies, See Page 3			
4314	51-1 <sup>a</sup> (see pg 28)	8	Sep 25 - Oct 24	Motorized Hunting Rule Applies in Unit 51, See Page 3			
4315	52-1 <sup>a</sup> (see pg 28)	3	Sep 25 - Oct 24	Motorized Hunting Rule Applies in Unit 52, See Page 3			
4316	52A-1 <sup>a</sup> (see pg 28)	5	Sep 25 - Oct 24	Motorized Hunting Rule Applies in Unit 53, See Page 3			
4317	54	3	Sep 25 - Oct 24				
4318	55-1 <sup>a</sup> (see pg 28)	1	Sep 25 - Oct 24	Motorized Hunting Rule Applies in Unit 56, See Page 3			
4319	58	5	Sep 25 - Oct 24	Motorized Hunting Rule Applies, See Page 3			
4320	59-1 <sup>a</sup> (see pg 28)	5	Sep 25 - Oct 24	Motorized Hunting Rule Applies, See Page 3			
4322	63-1 <sup>b</sup> (see pg 28)	5	Sep 25 - Oct 24				
4323	68	3	Sep 25 - Oct 24				



<sup>&</sup>lt;sup>a</sup> This hunt includes other units or parts of other units.

<sup>&</sup>lt;sup>b</sup> This hunt includes only a portion of this unit.

	2024 LAP Controlled Hunts Doe or Fawn Pronghorn				
Hunt No. Controlled Hunt Areas Tags Season Dates Notes				Notes	
4325	44-2 <sup>a</sup> (see pg 28)	25	Oct 25 - Nov 30	Motorized Hunting Rule Applies in Units 45 & 52, See Page 3	

	2024 LAP Controlled Hunts Archery Only Pronghorn — Either-Sex						
Hunt No.	Controlled Hunt Areas	Tags	Season Dates	Notes			
4328	40-1 <sup>a</sup> (see pg 28)	20	Aug 15 - Aug 30				
4329	46-1 <sup>a</sup> (see pg 28)	4	Aug 15 - Aug 30	Motorized Hunting Rule Applies in Unit 47, See Page 3			
4330	54	3	Aug 15 - Sep 15				
4331	55-1 <sup>a</sup> (see pg 28)	1	Aug 15 - Sep 15	Motorized Hunting Rule Applies in Unit 56, See Page 3			
4333	68	2	Aug 15 - Aug 30				
4334	68	8	Sep 10 - Sep 24				

2024 LAP Controlled Hunts Muzzleloader Only Pronghorn — Either-Sex					
Hunt No.	Controlled Hunt Areas	Tags	Season Dates	Notes	
4335	30A	4	Sep 25 - Oct 24	Motorized Hunting Rule Applies, See Page 3	
4336	41-2 <sup>b</sup> (see pg 28)	4	Sep 25 - Oct 24	Portion of Unit <b>only</b>	
4337	47	5	Sep 25 - Oct 24	Motorized Hunting Rule Applies, See Page 3	
4338	63-2 <sup>b</sup> (see pg 28)	5	Aug 15 - Sep 18		
4339	63-2 <sup>b</sup> (see pg 28)	5	Sep 19 - Oct 24		

	2024 LAP Controlled Hunts Short Range Weapon Only Pronghorn — Either-Sex				
Hunt No.	Controlled Hunt Areas	Tags	Season Dates	Notes	
4340	36A-1 <sup>a</sup> (see pg 28)	3	Sep 25 - Oct 24	Motorized Hunting Rule Applies, See Page 3	

<sup>&</sup>lt;sup>a</sup> This hunt includes other units or parts of other units. <sup>b</sup> This hunt includes only a portion of this unit.

# **Pronghorn Controlled Hunt Area Descriptions**

Please note that hunt areas are different for each species. For full text of legal description and boundaries for Game Management Units please refer to the 2024 Big Game Seasons and Rules brochure or visit, adminrules.idaho.gov/rules/current/13/130107.pdf

**Hunt Area 29-1** — All of Unit 29 except the Poison Creek **Hunt Area 54** — All of Unit 54. drainage.

**Hunt Area 30-1** — All of Unit 30 and that portion of Unit 21A south and east of Carmen Creek Road.

**Hunt Area 30A** — All of Unit 30A.

**Hunt Area 36A-1** — All of Units 36 and 36A.

**Hunt Area 36B-1** — All of Unit 36B, and that portion of Unit 28 upstream from and including the Iron Creek drainage.

**Hunt Area 37-1** — All of Units 37 and 37A, and that part of Unit 29 in the Poison Creek drainage.

**Hunt Area 38-1** — That portion of Unit 38 within the following boundary: starting at the junction of Interstate I-84 and State Highway 69, south on State Highway 69 to E. Avalon St., then West on E. Avalon St to Swan Falls Road, then south on Swan Falls Road to the Snake River, then east on the Snake River to State Highway 51, then north on State Highway 51 to Interstate I-84, then west on Interstate I-84 to point of beginning.

Hunt Area 39 — All of Unit 39.

Hunt Area 40 — All of Unit 40.

**Hunt Area 40-1** — All of Units 40, 41 and 42.

**Hunt Area 41-1** — That portion of Unit 41 west of State Highway 51 and all of Unit 42.

**Hunt Area 41-2** — That portion of Unit 41 east of State Highway 51.

**Hunt Area 44-1** — All of Unit 44 and that portion of Unit 45 within Camas Creek drainage.

**Hunt Area 44-2** — All of Units 44, 45 and 52.

**Hunt Area 45-1** — All of Unit 45 excluding that portion within Camas Creek drainage.

Hunt Area 46 — All of Unit 46.

**Hunt Area 46-1** — All of Units 46 and 47.

Hunt Area 47 — All of Unit 47.

Hunt Area 49 — All of Unit 49.

**Hunt Area 50** — All of Unit 50. **Caution:** parts of the Craters of the Moon National Monument and Preserve are closed to hunting. For information visit:

nps.gov/crmo/learn/management/lawsandpolicies.htm

**Hunt Area 51-1** — All of Unit 51 and that portion of Unit 63 within Butte County.

**Hunt Area 52-1** — All of Units 48 and 52.

**Hunt Area 52A-1** — All of Units 52A and 53. **Caution:** parts of the Craters of the Moon National Monument and Preserve are closed to hunting. For information visit: nps.gov/crmo/learn/management/lawsandpolicies.htm

**Hunt Area 55-1** — All of Units 55, 56 and 57.

Hunt Area 58 — All of Unit 58.

**Hunt Area 59-1** — All of Units 59 and 59A.

**Hunt Area 63-1** — That portion of Unit 63 south of State Highway 33.


**Hunt Area 63-2** — That portion of Unit 63 north of State Highway 33, excluding the Camas National Wildlife Refuge which is closed.

Hunt Area 68 — All of Unit 68.









# Landowner Appreciation Program (LAP) Black Bear Controlled Hunts

Hunters: Please check Black Bear Controlled Hunt Area descriptions on page 31.

Hunt Areas may change annually.

# Fall 2024 LAP Black Bear Controlled Hunts (Females with young are protected!)

Application period for Fall Black Bear is May 15 - June 15

Hunt No.	Controlled Hunt Areas	Tags	Season Dates	Notes
8310	1-1 <sup>b</sup> (see pg 31)	2	Sep 15 - Oct 9	Bait prohibited, See notes 1 & 2, Page 30, Caution: grizzly bears may be encountered
8311	22-1 <sup>a</sup> (see pg 31)	10	Sep 1 - Oct 31	Dogs prohibited Sep 15 - Oct 31, See Notes 1 & 2, Page 30
8312	32-1 <sup>a</sup> (see pg 31)	10	Sep 1 - Oct 31	Dogs prohibited Sep 15 - Oct 31, See Notes 1 & 2, Page 30, Motorized Hunting Rule Applies, See Page 3

#### **Notes:**

- 1. Controlled hunt tag holders must have a hound-hunter permit to use dogs in this hunt. Any dogs used must be under the control of the tag holder. Bears may not be pursued during this controlled hunt without having a controlled hunt tag in possession.
- 2. Nonresidents applying for a controlled hunt black bear where use of hounds are permitted must have applied and drawn a hound hunter permit during December of the previous year. **Nonresident hound hunter permits are limited,** see page 100 of the 2024 Big Game Seasons and Rules brochure for more information.

# Spring 2025 Black Bear Controlled Hunts (Females with young are protected!)

Application period for Spring Black Bear is January 15 - February 15

Hunt No.	Controlled Hunt Areas	Tags	Season Dates	Notes
8301	22-1 <sup>a</sup> (see pg 31)	8	Apr 1 - May 22	Bait prohibited
8302	32-1 <sup>a</sup> (see pg 31)	8	Apr 1 - May 22	Bait prohibited, Motorized Hunting Rule Applies, See Page 3

**These are 2025 spring black bear hunts.** Do NOT apply for these during the May 15 - June 15 application period. The application period is January 15 - February 15. Landowners who are eligible to apply will receive information in January of 2025.

<sup>&</sup>lt;sup>a</sup> This hunt includes other units or parts of other units.

<sup>&</sup>lt;sup>b</sup> This hunt includes only a portion of this unit.


# **Black Bear Controlled Hunt Area Descriptions**

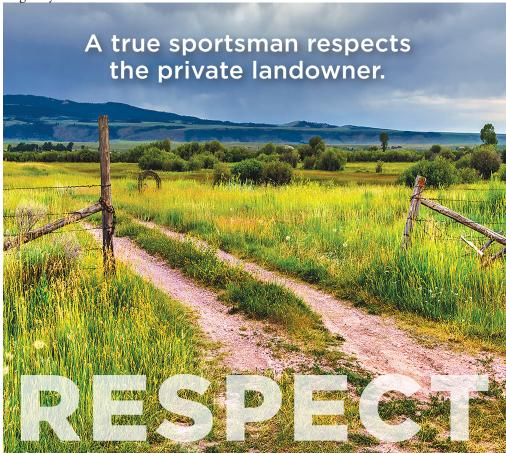
Please note that hunt areas are different for each species. For full text of legal description and boundaries for Game Management Units please refer to the 2024 Big Game Seasons and Rules brochure or visit, adminrules.idaho.gov/rules/current/13/130107.pdf

**Hunt Area 1-1** — That portion of Unit 1 within the following boundary: Beginning at the Idaho/Washington state line where it intersects the Pend Oreille River, then northward along the Idaho/Washington state line to the Lamb Creek drainage, then southeasterly along the northern edge of the Lamb Creek divide to Priest Lake, then along the southern shore of Priest Lake to the Soldier Creek drainage, then easterly along the northern edge of the Soldier Creek drainage to the Selkirk Divide, then southerly along the Selkirk Divide to Baldy Mountain, then easterly along Little Sand Creek to the Pend Oreille River, then westerly along the northern shore of the Pend Oreille River to the point of beginning and that portion of Unit 1 within the following boundary: Beginning at the confluence of the Moyie River and the Kootenai River, then west and north on the Kootenai River to the Copeland Bridge, then east on County Road 45 to the junction with State Highway 1, then south on State Highway 1 to the intersection with State Highway 95, then north and east on State Highway 95 to where State Highway 95 crosses the Moyie River, then south on the Moyie River to the point of beginning.

**Hunt Area 22-1** — All of Units 22 and 31.

**Hunt Area 32-1** — All of Unit 32A and that portion of Unit 32 north of Highway 52 and east of the Sweet-Ola Highway.





Treat landowners
as you would like to be treated,
and treat their land
as you would like yours
to be treated.

# Always ...

- Ask permission
- Leave gates as you found them
- **6** Don't litter
- Be courteous
- Don't drive off established roads
- **6** Express your thanks!





# Landowner Application and Drawing Common Questions and Answers

# 2024 Application Period is May 15 - June 15

The number of tags that a landowner is eligible for is based on the number of acres they have registered in the hunt area.

- Landowners with 320 639 acres are eligible to purchase leftover tags only.
  - Available on a first-come, first-served basis, beginning July 15 (or next business day) 10:00 am MTN of the current application year.
- Landowners with 640 4,999 acres are eligible to apply for one (1) tag per species and 1 "Extra" hunt tag per species.
- Landowners with 5,000+ acres are eligible to apply for up to two (2) tags per species and 1 "Extra" hunt tag per species.

A person is allowed only one (1) extra tag per species in a calendar year.

#### How does the LAP Application and Drawing work?

**Applications:** accepted May 15 through June 15 of the application year. Applications will be entered in a random drawing for tags. *Applications must be postmarked by June 15 to be accepted.* See page 35 for application.

- To apply registered landowners must submit an application, the appropriate application fees (\$6.25 for resident landowners and \$18.00 for nonresident landowners), and specify their 1st choice and optional 2nd choice for each species.
- Landowners who are eligible for two (2) tags can submit their application for the first and second tag on the same application. Hunt numbers for each tag must be filled out correctly and appropriate fees for applications must be included for each species.
- Successful applicants will be notified by mail no later than July 15.
- Leftover tags will be available on a first-come, first-served basis, beginning July 15 (or next business day) at 10 am MTN time.

**Drawing:** The LAP drawing process gives all applicants a chance at one tag (first tag application) before any landowner can draw a second tag (second tag application) for each registration by species. The controlled hunt drawing system processes and awards tags through the following steps:

- 1. The 1st choice hunts from first tag applications are processed through the random, weighted, controlled hunt drawing and tags are awarded.
- **2.** The 2nd choice hunts from first tag applications are then processed through the same random, weighted, controlled hunt drawing for hunts with remaining tags and tags are awarded.
  - No person can draw their 2nd choice hunt if all tags have already been awarded to 1st choice applicants.
- **3.** The 1st choice hunts from second tag applications (for landowners who are eligible for two (2) tags), are then processed through the random, weighted, controlled hunt drawing and tags are awarded.
  - No person can draw a second tag if all tags have been awarded to first tag applicants (including 1st choice and 2nd choice hunts).
- **4.** The 2nd choice hunts from second tag applications are then processed through the same random, weighted, controlled hunt drawing for hunts with remaining tags.

#### How do I apply for an "Extra" deer and/or elk tag?

Landowners are eligible to draw ONE (1) "Extra" LAP tag, per species, in addition to the tags that they are eligible to have.

• To be eligible, landowners MUST have property registered for the species they are applying in the areas where "Extra" tags are offered.

# Landowner Application and Drawing Common Questions and Answers

• Landowners MUST submit a separate application and fee. An Extra controlled hunt **cannot** be combined with a regular controlled hunt on the same application. For example: A Landowner *cannot* apply for a regular controlled hunt for their 1st choice *and* an Extra controlled hunt for their 2nd choice.

#### Are my chances of drawing a tag higher if I have more property registered?


Yes. The drawing is weighted based on registered acreage. Landowners receive one weighted entry for each 640 acres they have registered by unit for that species. For example:

- A landowner with 640 acres will receive one (1) entry for the hunt they are applying.
- A landowner with 1,280 acres (2 x 640 acres) will receive two (2) entries for the hunt they are applying.
- A landowner with 1,920 acres (3 x 640 acres) will receive three (3) entries for the hunt they are applying.

#### I didn't draw a tag for either my 1st choice OR my 2nd choice. Why didn't I draw?

The most common reason a landowner doesn't draw is because the hunt they are applying for is oversubscribed (areas with more landowners than tags available).

For additional questions on the LAP application and drawing please contact the Landowner Sportsman Coordinator in your Regional Office.



# NOXIOUS WEEDS ARE A SERIOUS THREAT TO IDAHO'S LANDS & WILDLIFE

Yellow Starthistle



Rush Skeletonweed

# THESE NOXIOUS WEEDS MAY BE DESTROYING YOUR FAVORITE HUNTING LOCATIONS!

#### Please join Idaho in the fight against noxious weeds!

For more information about Idaho's noxious weeds and how you can help stop their spread, log on to the Idaho Weed Awareness Campaign's website at:

# WWW.IDAHOWEEDAWARENESS.COM

#### **Landowner Appreciation Program - Controlled Hunt Application 2024**

This application must include your first choice and second choice (optional) hunt number, the correct fees, and your land registration number.

## 2024 Application Period is May 15 - June 15

ens

Registered	Landowner:	Land Registration No						
		Please check ONE	Resident	No	nresident			
1st Tag App	olying For:	PLEASE PRII	Apply \$1 of the Application Fee to Citizen Against Poaching? (not an additional fee)					
	1st Choice	2nd Choice (	optional) Res	ident	Nonresident	YES	NO	
Deer	Hunt No	Hunt No	Fee	\$6.25 F	ee \$18.00			
Elk	Hunt No	Hunt No	Fee	\$6.25 F	ee \$18.00			
Pronghorn	Hunt No	Hunt No	Fee	\$6.25 F	ee \$18.00			
Black Bear	Hunt No	Hunt No	Fee	\$6.25 F	ee \$18.00			
2nd Tag Applying For: (if you own 5,000 or more acres in Landowner Appreciation Program)								
	1st Choice	2nd Choice (	optional) Res	ident	Nonresident	YES	NO	
Deer	Hunt No	Hunt No	Fee	\$6.25 F	ee \$18.00			
Elk	Hunt No	Hunt No	Fee	\$6.25 F	ee \$18.00			
Pronghorn	Hunt No	Hunt No	Fee	\$6.25 F	ee \$18.00			
Black Bear	Hunt No	Hunt No	Fee	\$6.25 F	ee \$18.00			
<b>Extra Tag applying for (eligible property only):</b> (extra LAP tag hunts must be applied for separately from other LAP controlled hunts and is a separate application fee, see page 32 for more information)								
	1st Choice	2nd Choice (	optional) Res	ident	Nonresident	YES	NO	
Deer	Hunt No	Hunt No	Fee	\$6.25 F	ee \$18.00			
Elk	Hunt No	Hunt No	Fee	\$6.25 F	ee \$18.00			
			то	TAL\$				
associated entity, controlling intere tags within the sa	, wholly-owned sub est is maintained by ame hunt area. I un	egistered property for which I am a bsidiary, corporation, or limited lial or a single individual, partnership of aderstand that I may be required to not complying I could become inel	pility corporation we recorporation of and to show proof of co	wherein 50% other regist ntrolling int	or more of the ered property ap erest for registe	ownership or oplying for LA red properties	1 <i>P</i> 5.	
Registered Landowner's Signature Date  (Application MUST be signed by Registered Landowner or Authorized Representative to be valid.)								
		ee signed by Registered Lando RS, LAND(S) and/or APPLICANT'		-				



# For Information, Call:

555 Deinhard Ln., McCall, ID 83638

<b>Headquarters</b>	0
Panhandle Region (208) 769-1414 2885 W. Kathleen Ave., Coeur d'Alene, ID 83815	ŀ
<b>Clearwater Region</b> (208) 799-5010 3316 - 16th Street, Lewiston, ID 83501	O
<b>Southwest Region</b>	5
McCall Subregion (208) 634-8132	7

<b>Magic Valley Region (208) 324-4359</b> 324 South 417 East, Suite #1, Jerome, ID 83338
<b>Southeast Region (208) 232-4703</b> 1345 Barton Rd., Pocatello, ID 83204
<b>Upper Snake Region</b>
<b>Salmon Region</b>

The information contained in this brochure summarizes the rules pertaining to Landowner Appreciation Program for the taking of deer, elk and pronghorn. The official rules are available from the Division of Statewide Administrative Rules, Department of Administration, Statehouse Mail, Boise, ID 83720, and may be reviewed in some libraries. Refer to the Game Management Unit boundary descriptions and controlled hunt area descriptions in the Annual Big Game Seasons brochure for legal boundaries. Idaho Fish and Game adheres to all applicable state and federal laws and regulations related to discrimination on the basis of race, color, national origin, age, sex, or handicap. If you feel you have been discriminated against in any program, activity, or facility of Fish and Game, or if you desire further information, please write to: Idaho Department of Fish and Game, P.O. Box 25, Boise, ID 83707; OR Office of Human Resources, U.S. Fish and Wildlife Service, Department of the Interior, Washington, DC 20240.

Costs associated with this publication are available from Idaho Fish and Game in accordance with Section 60-202, Idaho Code.